

A1 Birtley to Coal House

Scheme Number: TR010031


6.2 Environmental Statement - Figures Figure 7.7 Viewpoint Photomontages

- Viewpoint 15

APFP Regulation 5(2)(a)

Planning Act 2008

Infrastructure Planning (Applications: Prescribed Forms and Procedure) Regulations 2009



Volume 6



Infrastructure Planning

Planning Act 2008

The Infrastructure Planning (Applications: Prescribed Forms and Procedures) Regulations 2009

A1 Birtley to Coal House

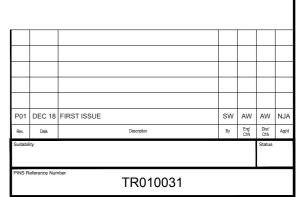
Development Consent Order 20[xx]

Environmental Statement - Figures

Regulation Reference:	APFP Regulation 5(2)(a)
Planning Inspectorate Scheme Reference	TR010031
Application Document Reference	TR010031/APP/6.2
Author:	A1 Birtley to Coal House Project Team, Highways England

Version	Date	Status of Version
Rev 0	14 August 2019	Application Issue





highways england

A1 Birtley to Coal House Scheme

Figure 7.7.4 Sheet 1 of 8 Viewpoint 15 - Crathie Summer Existing View

Drawing Number HE PIN HE551462 PO1 6.2 LE

OS Reference: Direction of View: NORTH EAST Distance to Scheme: 50m

NZ 27517 57054


Horizontal Field of View: Vertical Field of View: Camera:

160° 39.6° CANON EOS 5DS

Sigma 50mm f1.4 DG HSM | A (Canon) Lens: Camera Height: 1.5m Date & Time: 2/8/18 12:29

Not representative of scale and distance





highways england

A1 Birtley to Coal House Scheme

Not representative of scale and distance

Figure 7.7.4 Sheet 2 of 8 Viewpoint 15 - Crathie Summer Year of Opening

PO1 6.2 HE PIN HE551462 LE

OS Reference: Direction of View: NORTH EAST Distance to Scheme: 50m

NZ 27517 57054


Horizontal Field of View: Vertical Field of View: Camera:

160° 39.6° CANON EOS 5DS

Sigma 50mm f1.4 DG HSM | A (Canon) Lens: Camera Height: 1.5m Date & Time:

2/8/18 12:29





highways england

A1 Birtley to Coal House Scheme

Not representative of scale and distance

Figure 7.7.4 Sheet 3 of 8 Viewpoint 15 - Crathie Summer Design Year

ale	Drawn	Eng. Check	Approved	Authorised
NTS	SW	AW	AW	NJA
ginal Size A3	Date DEC18	Date DEC18	Date DEC18	Date DEC18
wing Number PIN 551462		Originator WSP	Volume 6.2	Revision PO1
<u>,</u>		PН	LE 003	PW Stage Co

OS Reference: Direction of View: NORTH EAST Distance to Scheme: 50m

NZ 27517 57054

Horizontal Field of View: Vertical Field of View: Camera:

160° 39.6° CANON EOS 5DS

Lens: Camera Height: 1.5m Date & Time:

Sigma 50mm f1.4 DG HSM | A (Canon) 2/8/18 12:29



OS Reference : NZ 2
Direction of View: NOR
Distance to Scheme: 50m

NZ 27517 57054 NORTH EAST 50m Horizontal Field of View: Vertical Field of View: Camera:

40° 39.6° CANON EOS 5DS

Lens: Sigma
Camera Height: 1.5m
Date & Time: 2/8/18

Sigma 50mm f1.4 DG HSM | A (Canon) 1.5m 2/8/18 12:29 View flat at comfortable arm's length. If viewing this image on a screen, enlarge to full screen height.

Figure 7.7.4 Sheet 4 of 8 Viewpoint 15 - Crathie Summer 40° Single Frame HE551462-WSP-6.2-ZZ-PH-LE-003



TR010031

highways england

A1 Birtley to Coal House Scheme

Not representative of scale and distance

Figure 7.7.4 Sheet 5 of 8 Viewpoint 15 - Crathie Wint er Existing View

Drawing Number HE PIN HE551462 PO1 6.2 LE

OS Reference: Direction of View: NORTH EAST Distance to Scheme: 50m

NZ 27517 57054

Horizontal Field of View: Vertical Field of View: Camera:

160° 39.6° CANON EOS 5DS

Sigma 50mm f1.4 DG HSM | A (Canon) Lens: Camera Height: 1.5m Date & Time:

13/11/18 13:45



TR010031

highways england

A1 Birtley to Coal House Scheme

Not representative of scale and distance

Figure 7.7.4 Sheet 6 of 8 Viewpoint 15 - Crathie Winter Year of Opening

Drawing Number HE PIN HE551462 PO1 6.2 LE

OS Reference: Direction of View: NORTH EAST Distance to Scheme: 50m

NZ 27517 57054

Horizontal Field of View: Vertical Field of View: Camera:

160° 39.6° CANON EOS 5DS

Lens: Camera Height: 1.5m Date & Time: 13/11/18 13:45

Sigma 50mm f1.4 DG HSM | A (Canon)



TR010031

highways england

A1 Birtley to Coal House Scheme

Not representative of scale and distance

Figure 7.7.4 Sheet 7 of 8 Viewpoint 15 - Crathie Winter Design Year

Drawing Number HE PIN HE551462 PO1 6.2 LE

OS Reference: Direction of View: NORTH EAST Distance to Scheme: 50m

NZ 27517 57054

Horizontal Field of View: Vertical Field of View: Camera:

160° 39.6° CANON EOS 5DS

Sigma 50mm f1.4 DG HSM | A (Canon) Lens: Camera Height: 1.5m

Date & Time:

13/11/18 13:45



OS Reference : Direction of View: NORTH EAST Distance to Scheme: 50m

Horizontal Field of View: Vertical Field of View: Camera:

39.6° CANON EOS 5DS

Camera Height: 1.5m Date & Time:

Sigma 50mm f1.4 DG HSM | A (Canon) 13/11/18 13:45

View flat at comfortable arm's length. If viewing this image on a screen, enlarge to full screen height.

Figure 7.7.4 Sheet 8 of 8 Viewpoint 15 - Crathie
Winter 40° Single Frame
HE551462-WSP-6.2-ZZ-PH-LE-003 If you need help accessing this or any other Highways England information, please call **0300 470 4580** and we will help you.

© Crown copyright 2019.

You may re-use this information (not including logos) free of charge in any format or medium, under the terms of the Open Government Licence. To view this licence:

visit www.nationalarchives.gov.uk /doc/open-government-licence/write to the Information Policy Team, The National Archives, Kew, London TW9 4DU, or email psi@nationalarchives.gsi.gov.uk.

This document is also available on our website at www.gov.uk /highways

If you have any enquiries about this document A1BirtleytoCoalhouse@highwaysengland.co.uk or call **0300 470 4580***.

*Calls to 03 numbers cost no more than a national rate call to an 01 or 02 number and must count towards any inclusive minutes in the same way as 01 and 02 calls.

These rules apply to calls from any type of line including mobile, BT, other fixed line or payphone. Calls may be recorded or monitored.

Registered office Bridge House, 1 Walnut Tree Close, Guildford GU1 4LZ Highways England Company Limited registered in England and Wales number 09346363